EMIGMA 9.5 **TDEM**

For Vista/W7/W8.1 and W10

EMIGMA for TDEM

ground, airborne, borehole, underground

Time Domain EM

ground, airborne, borehole, marine Impulse and Step Response Coil and Magnetometer Sensors accurate system response

Zonge, TerraTEM, Geonics, TEM-FAST, Phoenix, WTEM, DigiAtlantis, SMARTEM, Crone, UTEM VTEM, SkyTEM, HeliTEM, GEOTEM, MEGATEM, GENESIS

Data Processing

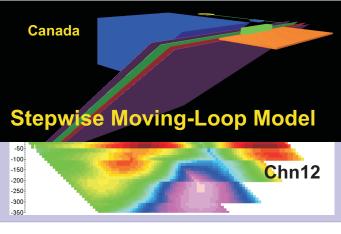
Data and position correction 1D digital, spatial and statistical decimation filters Impulse to Step & coil to magnetometer processing Decay rate processing and imaging for grids and individual points survey grid transformations Complete tools for airborne QC/QA and compilation


Data Display and Analyses

Survey & data imaging, contouring with rapid transitions 3D Surfaces ~ Contours ~ ~ Line Plots 5 interpolation techniques with accurate inline sampling Time Decay maps Easy &quick transitions for all display applications Pseudo-depth displays and apparent rho calculations

3D Modeling

Extremely Fast and Accurate 3D simulations Very Accurate/Fast Induct ive Plate algorithm with conductive background 3D visualization model definition with data display Unlimited prism, plate and polyhedra targets Freespace and Conducting Background Models Multiple body interactions, Magnetic and IP effects in EM data Topography effects and full contrast handling Fast, accurate multi-plate inductive responses







Processing, Imaging & Interpretation Suite for Mining, Oil & Gas, Near Surface
Exploration, Environmental, UXO, Geotechnical, Delineation

For Vista/W7/W8.1 and W10

EMIGMA 9.5

Time Domain EM

ground, airborne, borehole, marine, xhole

1D Inversions

- Ground, Airborne and Borehole Surveys
- Accurate system response for
 coil or magnetometer receivers
 Smooth Occam and discrete Marquardt-style algori
 Multiple starting models with full constraints
 including lateral constraints
 In-loop, Out-of-Loop, Moving Loop and
 Fixed Loop Configurations
 Vertical and Horizontal fields

Southern US

Airborne TEM Inversion

Multi-station Inversions, Multi-Frequency Inversions, Multi-Separation Inversions for moving loop Multi-Receiver Inversions Moving data station window

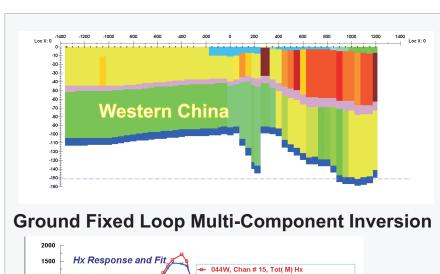
Step and Impulse Response

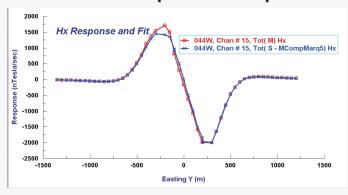
Automatic intermediate model saving for large data sets

User-controlled stop and start capability

2D section and Depth slice visualization and exports

3D volume displays with section and depth cutting





Processing, Imaging & Interpretation Suite

Exploration, Environmental, UXO, Geotechnical, Delineation